Environmental Protection (Darling Range Bauxite Mining Proposals) Exemption Order 2023

Alcoa Monthly Report
Clause 10

February 2024



Monthly Reporting Dashboard – Page 1




Section 1 – Clause 6 Drainage Incidents

Site	No. Events (Feb-24)		
Huntly	0		
Willowdale	0		
Total	0		

Alcoa has provided the raw turbidity monitoring data to the CEO as required by Clause 10(2)(b) of the *Environmental Protection (Darling Range Bauxite Mining Proposals) Exemption Order* 2023. Publication of the raw data has been deferred.

Section 2 – Clause 10 2(c) (i) Production and Exploration Summary					
Production (HUN and WDL)	Month (Feb-24)	YTD (CY)	Limit	Status	
Production Tonnes Huntly	1.5	3.6			
Production Tonnes Willowdale	0.8	1.6			
Total Bauxite Production Tonnes	2.3	5.2	38 MT		
Exploration	Month (Feb-24)	YTD (CY)	Limit	Status	
Total Exploration Holes	6,799	14,011	105,000		



Section 3 Clause 10 2(c) (i) and Clause 10 2(c) (iii) Activities Summary and Forecast

Area	February 2024		March 2024			April 2024			
	Cleared	Stabilised	Seeded	Clearing	Stabilised	Seeded	Clearing*	Stabilised	Seeded
Huntly									
Total HUN Mine Disturbance Footprint (ha)	0	16.2	53.2	0	19.5	144.0	40.0	0	165.0
Willowdale									
Total WDL mine disturbance footprint (ha)	0	0	27.0	0	0	17.5	0	0	25.2

Definitions

- Cleared disturbance to native vegetation and other flora
- Stabilised—in relation to an area that has been disturbed, means carry out landscaping, ripping and other appropriate operations to prevent erosion of sediment, promote infiltration and manage surface water runoff
- Seeded landform established and seeding complete

^{*} Forecast for April is pending FCA approval to clear at Huntly therefore clearing has not occurred in February

Monthly Reporting Dashboard – Page 2

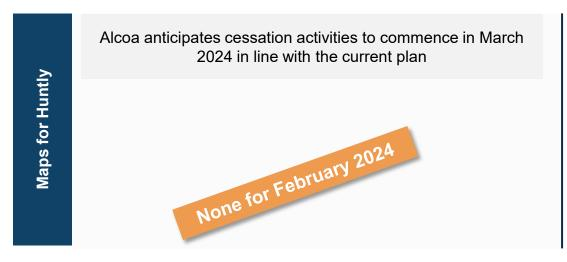


Section 4 – Clause 2(c) (ii) Activities Ceased during the Period

Aron	February 2024				
Area	Haul Roads ^(a)	Infrastructure ^(b)	Mining		
Within 1km Reservoir (ha)	None this period	None this period	None this period		
Serpentine Pipehead Dam Catchment (ha)	None this period	None this period	None this period		
Within RPZ and >16% average slope (ha)	None this period	None this period	None this period		
Within 10m of BC nesting/significant trees (ha)	None this period	None this period	None this period		

Definitions

- (a) Haul roads includes road infrastructure
- **(b)** Infrastructure Includes drainage control, mining and monitoring infrastructure



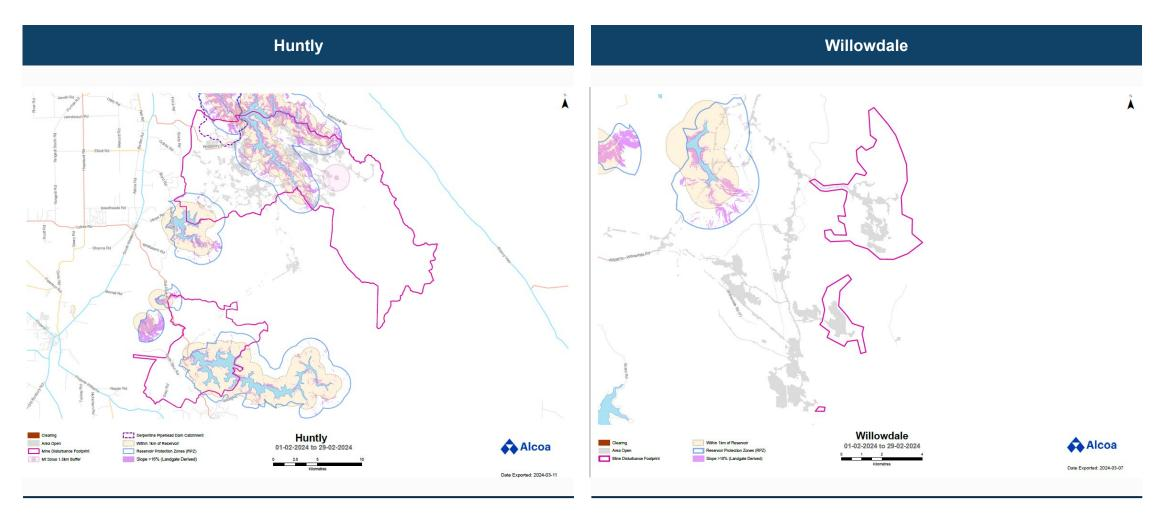
Maps for Willowdale

Cessation of mining activities in the above-mentioned areas is not applicable to the Willowdale mine

None for February 2024

Appendix A – Monitoring Results

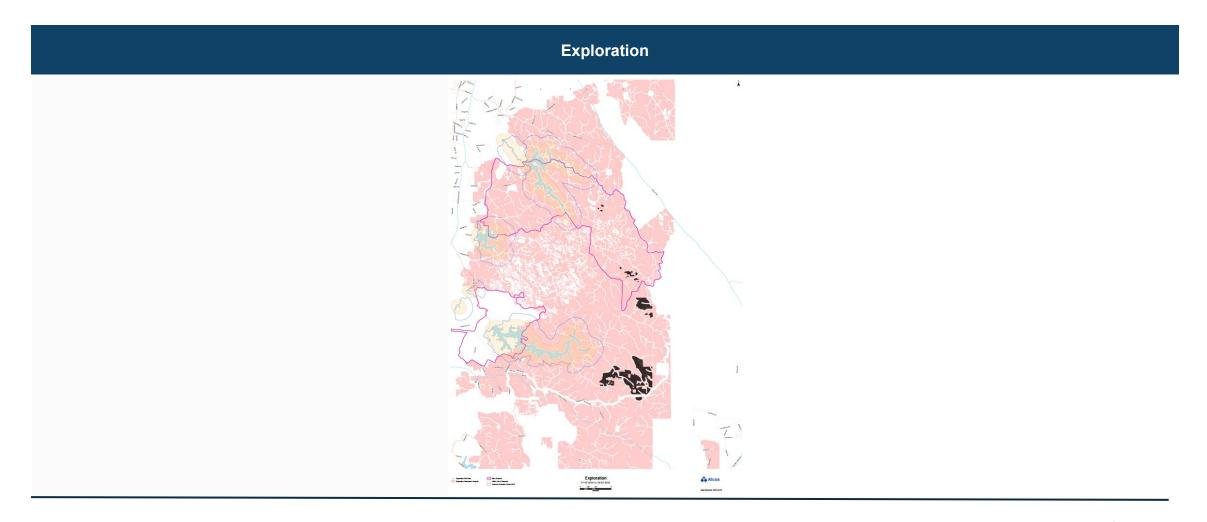




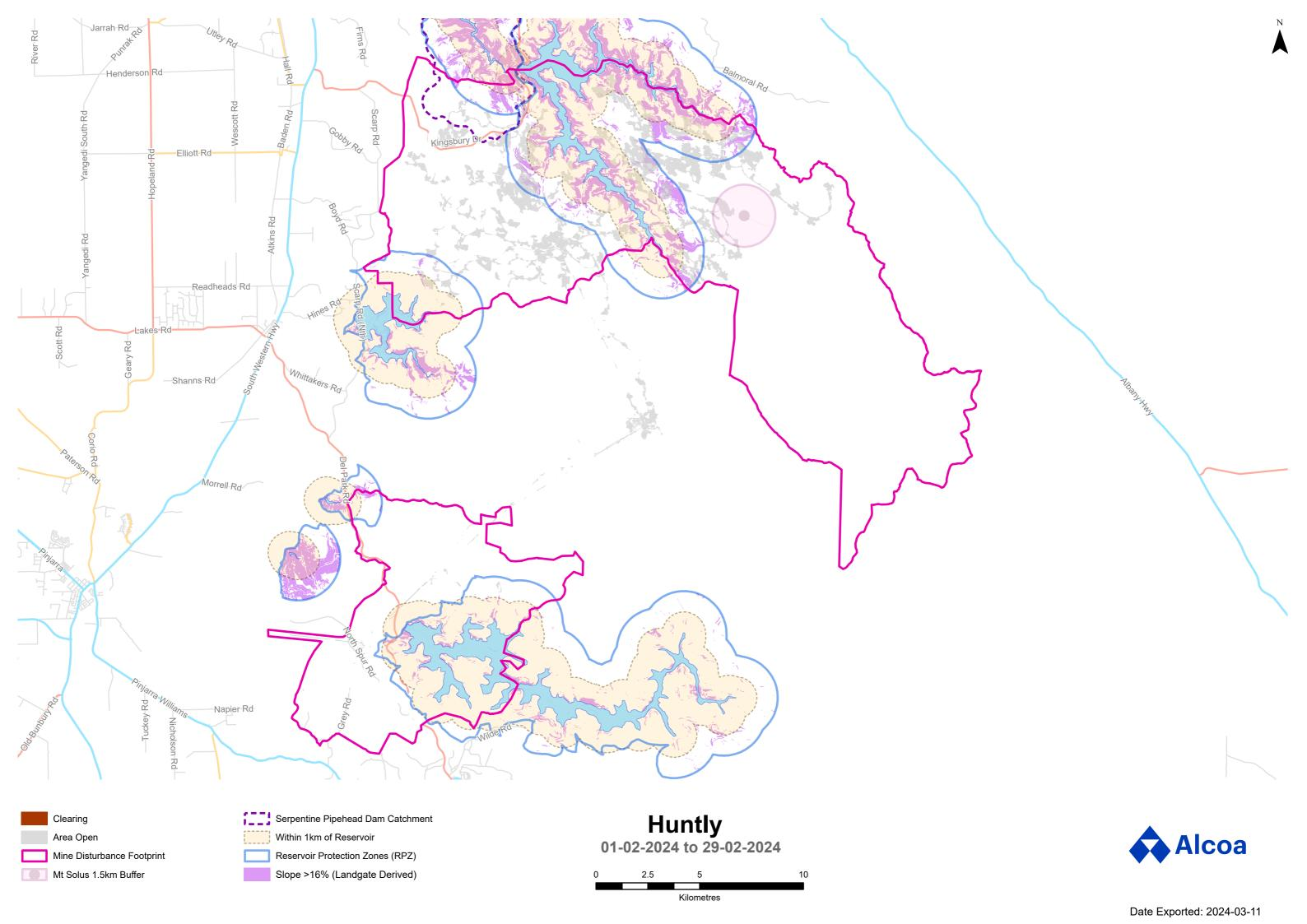
4

Appendix A – Monitoring Results

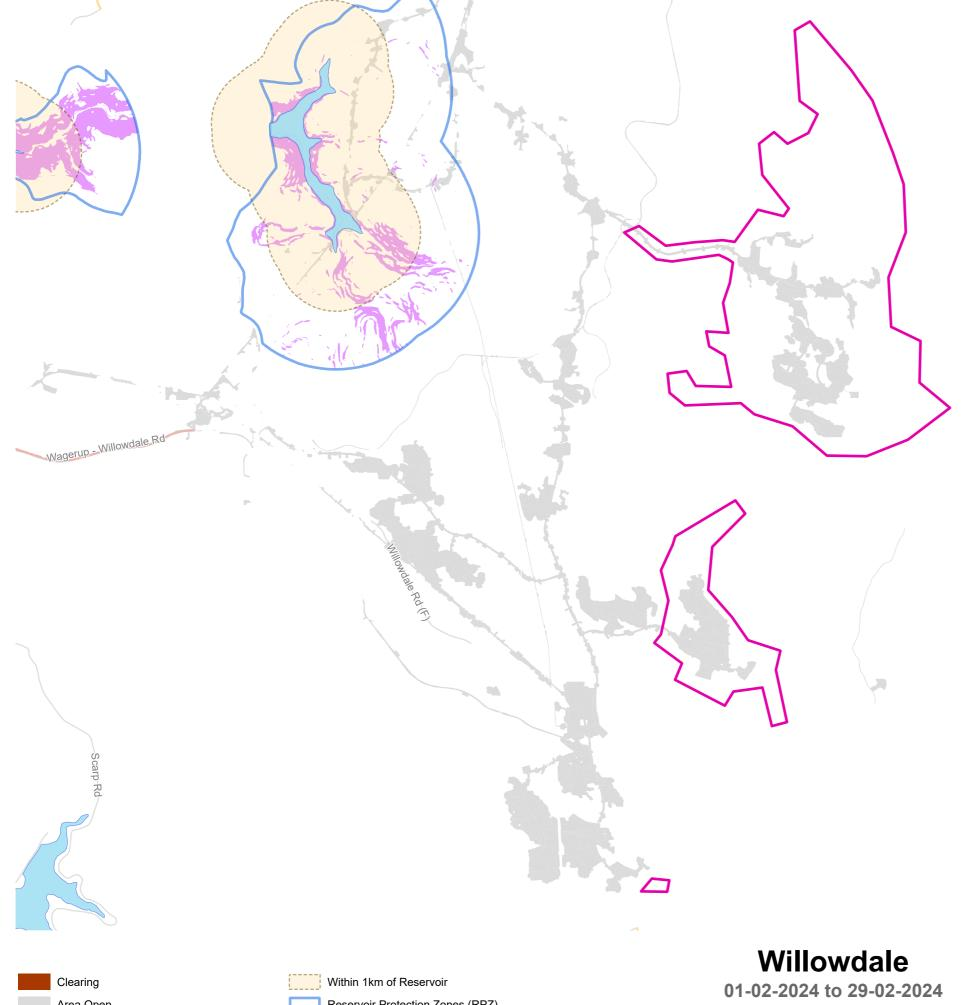




5













Date Exported: 2024-03-07

